

# FY 2020-2029 Transportation Improvement Program TIP

### Adopted

December 2019

Amendment 1 – June 11, 2020

Amendment 2 - November 19, 2020

Amendment 3 – May 13, 2021

Amendment 4 – August 19, 2021

Amendment 5 – December 9, 2021

Amendment 6 – January 31, 2022

Amendment 7 – October 13, 2022

Amendment 8 – March 9, 2023

DRAFT Amendment 9 - May 11, 2023

Amendment 9 1 of 27

Amendment 9 2 of 27

## Amendment 9 - Proposed July 6th Item N

BL-0073 ONSLOW PROJ. CATEGORY DIVISION

- JACKSONVILLE URBAN AREA METROPOLITAN PLANNING ORGANIZATION

CONSTRUCT PEDESTRIAN IMPROVEMENTS ALONG GUM BRANCH ROAD FROM ONSVILLE DRIVE TO ONSVILLE DRIVE

MODIFY PROJECT AT THE REQUEST OF THE MPO

FY 2024 - \$ 256,000 (CRPDA) FY 2024 - \$ 64,000 (L)

\$320,000

3 of 27 Amendment 9

\$1,104,000 (T)

\$3.356,000 (T)

\$1,792,000 (T) \$21,007,000

\$52,000 (T)

FY 2025 -

FY 2026 -

FY 2027 -

FY 2028 -

CONSTRUCTION

### **Amendment 8 – January 2023 Item N**

### STIP ADDITIONS

BL-0073 - JACKSONVILLE URBAN AREA SR 1308 (GUM BRANCH ROAD), CONSTRUCT 1000 FEET ENGINEERING FY 2024 -\$256,000 (CRPDA) ONSLOW METROPOLITAN PLANNING ORGANIZATION OF SIDEWALK FROM INTERSECTION OF NC 53 \$64,000 (L) FY 2024 -PROJ.CATEGORY (WESTERN BOULEVARD) AND GUM BRANCH ROAD TO \$320,000 THE CITY OF JACKSONVILLE LIMITS. CONSTRUCT 1600 DIVISION FEET OF SIDEWALK FROM ONSVILLE DRIVE TO ONSVILLE DRIVE. ADD PROJECT AT THE REQUEST OF THE MPO. STIP MODIFICATIONS HS-2002Q - JACKSONVILLE URBAN AREA US 258, US 258 BETWEEN NC 24 IN RICHLANDS AND US CONSTRUCTION FY 2025 -\$357.000 (HSIP) **JONES** METROPOLITAN PLANNING ORGANIZATION 70 IN KINSTON. FY 2026 -\$228,000 (HSIP) LENOIR \$585,000 - DOWN EAST RURAL PLANNING MODIFY PROJECT DESCRIPTION TO EXTEND PROJECT ONSLOW ORGANIZATION LIMITS. PROJ.CATEGORY - EASTERN CAROLINA RURAL PLANNING REGIONAL ORGANIZATION HS-2003X - JACKSONVILLE URBAN AREA NC 24, AT SR 1514 (PHILLIPS LOOP ROAD) IN CONSTRUCTION FY 2026 -\$202,000 (HSIP) METROPOLITAN PLANNING ORGANIZATIONSWANSBORO, INSTALL CROSSWALKS WITH ONSLOW \$202,000 PROJ.CATEGORY PEDESTRIAN SIGNALS AND ADVANCE FLASHERS. STATEWIDE ADD PROJECT BREAK AT THE REQUEST OF THE TRANSPORTATION MOBILITY AND SAFETY DIVISION. U-5787 JACKSONVILLE URBAN AREA SR 2715 (TRADE STREET), NC 53 (WESTERN RIGHT-OF-WAY FY 2024 -\$435,000 (T) METROPOLITAN PLANNING ORGANIZATION BOULEVARD) TO MCDANIEL DRIVE IN JACKSONVILLE. \$5,222,000 (T) ONSLOW FY 2025 -PROJ.CATEGORY CONSTRUCT ROADWAY ON NEW LOCATION. FY 2026 -\$5,222,000 (T) DIVISION FY 2027 -\$1,360,000 (T) TO ALLOW ADDITIONAL TIME TO ADDRESS \$1,360,000 CONSTRUCTABILITY CHALLENGES, DELAY RIGHT-OF-FY 2028 -(T) UTILITIES FY 2024 -\$1,104,000 WAY AND UTILITIES FROM FY 23 TO FY 24 AND (T)

CONSTRUCTION FROM FY 25 TO FY 26.

Amendment 9 4 of 27

### Amendment 7 - August 2022 Item N

### STIP MODIFICATIONS

NC 53 (WESTERN BOULEVARD), NC 53 (WESTERN \* W-5203U JACKSONVILLE URBAN AREA UTILITIES. FY 2023 -\$23,000 (HSIP) METROPOLITAN PLANNING ORGANIZATIONBOULEVARD) AT SR 1336 (HENDERSON DRIVE). ONSLOW CONSTRUCTION FY 2023 -\$1,550,000 (HSIP) PROJ.CATEGORY INTERSECTION IMPROVEMENTS. \$1.573.000 REGIONAL ADD PROJECT BREAK AT THE REQUEST OF THE DIVISION. \* W-5703DIV - GRAND STRAND METROPOLITAN VARIOUS, SAFETY IMPROVEMENTS AT VARIOUS RIGHT-OF-WAY FY 2022 -\$30,000 (HSIP) BRUNSWICK PLANNING ORGANIZATION LOCATIONS. CONSTRUCTION FY 2022 -\$180,000 (HSIP) DUPLIN - WILMINGTON URBAN AREA ADD CONSTRUCTION IN FY 23 NOT PREVIOUSLY FY 2023 -\$180,000 (HSIP) NEW HANOVER METROPOLITAN PLANNING ORGANIZATION PROGRAMMED. \$390,000 ONSLOW JACKSONVILLE URBAN AREA PENDER METROPOLITAN PLANNING ORGANIZATION SAMPSON MID-CAROLINA RURAL PLANNING PROJ.CATEGORY ORGANIZATION DIVISION - EASTERN CAROLINA RURAL PLANNING ORGANIZATION

STIP	NAC	חר	IEIC	<b>Δ</b> Τ	-	ıc

\* W-5703REG GRAND STRAND METROPOLITAN VARIOUS, SAFETY IMPROVEMENTS AT VARIOUS RIGHT-OF-WAY FY 2022 -\$30,000 (HSIP) BRUNSWICK PLANNING ORGANIZATION LOCATIONS. CONSTRUCTION FY 2022 -\$180,000 (HSIP) DUPLIN ADD CONSTRUCTION IN FY 23 NOT PREVIOUSLY FY 2023 -\$180,000 (HSIP) - WILMINGTON URBAN AREA METROPOLITAN PLANNING ORGANIZATION PROGRAMMED. NEW HANOVER \$390,000 ONSLOW - JACKSONVILLE URBAN AREA PENDER METROPOLITAN PLANNING ORGANIZATION SAMPSON - MID-CAROLINA RURAL PLANNING PROJ.CATEGORY ORGANIZATION REGIONAL - EASTERN CAROLINA RURAL PLANNING **ORGANIZATION** - CAPE FEAR RURAL PLANNING ORGANIZATION

\* W-5703SW - GRAND STRAND METROPOLITAN VARIOUS, SAFETY IMPROVEMENTS AT VARIOUS RIGHT-OF-WAY FY 2022 -\$40,000 (HSIP) FY 2022 -BRUNSWICK PLANNING ORGANIZATION LOCATIONS CONSTRUCTION \$240,000 (HSIP) DUPLIN - WILMINGTON URBAN AREA ADD CONSTRUCTION IN FY 23 NOT PREVIOUSLY FY 2023 -\$240,000 (HSIP) **NEW HANOVER** METROPOLITAN PLANNING ORGANIZATION PROGRAMMED. \$520,000 ONSLOW - JACKSONVILLE URBAN AREA PENDER METROPOLITAN PLANNING ORGANIZATION SAMPSON MID-CAROLINA RURAL PLANNING PROJ.CATEGORY

ORGANIZATION STATEWIDE - EASTERN CAROLINA RURAL PLANNING ORGANIZATION

- CAPE FEAR RURAL PLANNING

ORGANIZATION

- CAPE FEAR RURAL PLANNING

ORGANIZATION

Amendment 9 5 of 27

### Amendment 7 - October 2022 Item N

### STIP MODIFICATIONS

\* R-5783 - GRAND STRAND METROPOLITAN VARIOUS, DIVISION 3 PROGRAM TO UPGRADE CONSTRUCTION FY 2022 -\$200,000 (S) PLANNING ORGANIZATION INTERSECTIONS TO COMPLY WITH THE AMERICANS BRUNSWICK FY 2022 -\$800,000 (TA) - WILMINGTON URBAN AREA WITH DISABILITIES ACT (ADA) USING METROPOLITAN PLANNING ORGANIZATIONTRANSPORTATION ALTERNATIVES (TA) FUNDS. FY 2023 - \$200,000 (S) FY 2023 - \$800,000 (TA) DUPLIN NEW HANOVER ADD FUNDING IN FY 23 NOT PREVIOUSLY - JACKSONVILLE URBAN AREA ADD FUNDING II METROPOLITAN PLANNING ORGANIZATION PROGRAMMED. ONSLOW

PENDER

SAMPSON SAMPSON - MID-CAROLINA RURAL PLANNING ORGANIZATION

DIVISION

- EASTERN CAROLINA RURAL PLANNING

ORGANIZATION

- CAPE FEAR RURAL PLANNING

ORGANIZATION

Amendment 9 6 of 27 The Jacksonville Urban Area Metropolitan Planning Organization (JUMPO) has cooperatively developed this Metropolitan Transportation Improvement Program (TIP) with the North Carolina Department of Transportation (NCDOT), Jacksonville Transit, Onslow United Transit System (OUTS), and the Albert J. Ellis Airport as required by the Federal Highway Administration (FHWA) and Federal Transit Administration (FTA).

This document reflects transportation investment priorities and programs transportation projects for potential funding over the ten-year period of FY 2020-2029. Projects programmed in the first six years of the document (FY 2020-2025) depict the funding committed in the Transportation Improvement Program. Projects programmed in the remaining years (FY 2026-2029) are illustrative.

The Metropolitan Transportation Plan (MTP) is the basis for this programming document. JUMPO completed its most recent LRTP in January 2019. Additional information on individual projects can be found in the MTP online at <a href="www.jumpo-nc.org">www.jumpo-nc.org</a>. JUMPO has incorporated safety performance targets as required by FHWA and NCDOT. Both the MTP and this TIP incorporate performance measures by including the adopted targets for pavement, bridge maintenance, system performance, freight, and transit assist management. These established performance measures have their beginnings in federal legislation (MAP-21 and the FAST Act) and are intended to increase the accountability and transparency of federal highway programs through performance based planning.

The North Carolina General Assembly passed Strategic Transportation Investment legislation in 2014 mandating how projects would be selected for the TIP. All projects were input into the SPOT Online system in fall 2017. Based on scores and funding availability, a list of Statewide Mobility projects was released in spring 2018. All projects in all categories had quantitative scores assigned based on modal criteria and were released in mid-summer. Public comment periods provided opportunities for members of the public to comment on projects and provide feedback to the Technical Coordinating Committee (TCC) and Transportation Advisory Committee (TAC) on how local input points should be assigned to projects in both the Regional and Division Impact tiers. The TAC later assigned their Regional local points at their July 2018 meeting and their Division points at their October 2018 meeting. The draft list of projects to be funded was released by NCDOT in January 2019, later revised in August 2019, and adopted by the Board of Transportation in September 2019.

In November 2020, the State Board of Transportation adopted a re-programmed STIP adjusting project schedules in order to ensure a fiscally constraint Program in accordance with federal law. Projects that were committed as a result of Prioritization 5.0 remain committed even if funding is shown through FY 2027. Projects that fall in FY 2030 or later are shown for either illustrative purposes or to show fiscal impact.

All highway projects in the TIP, including all phases, are the responsibility of NCDOT. Preliminary Engineering for all projects (except Bicycle and Pedestrian Projects) is accounted for under a Statewide Line Item which also includes environmental analysis.

Amendment 9 7 of 27

Local match for all projects is provided by NCDOT unless otherwise stated. Costs listed in the document are total costs. Most federal sources require a 20% local match, although some federal funding types either require no match or only 10%.

The Public Transportation section documents the expenditures of the Sections 5307 and 5303 grants. The MPO public participation process for the development of the TIP meets the requirements for the FTA Programming of Projects.

The final section of the document lists Statewide Projects. These projects are those that are programmed for work throughout the state and may be applicable in the Jacksonville area.

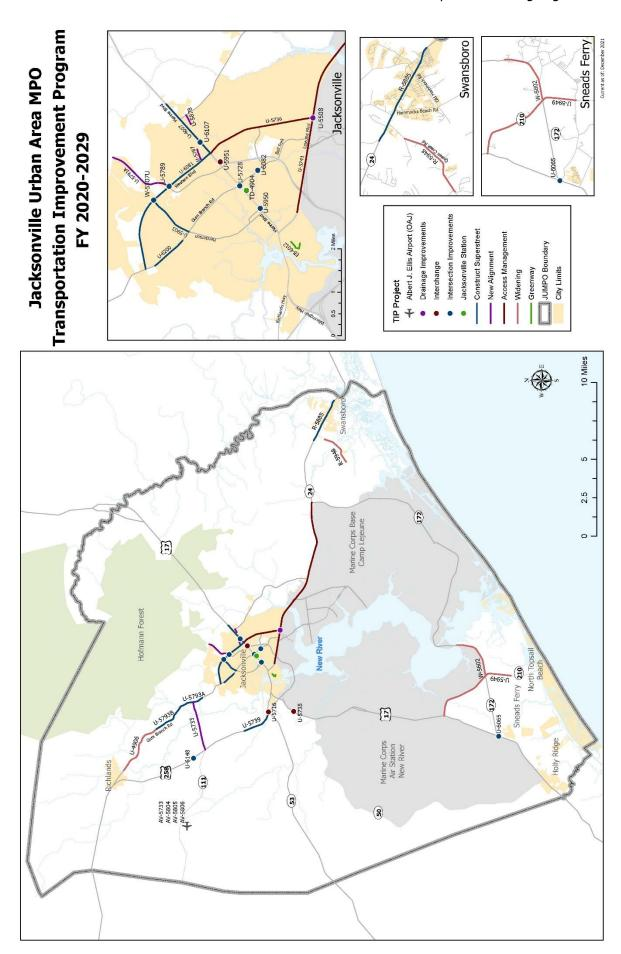
### **Performance Management**

The Jacksonville Urban MPO has established performance management targets for highway safety, infrastructure condition, congestion, system reliability, emissions, freight movement and transit. The Jacksonville Urban MPO anticipates meeting their identified targets with the mix of projects included in the FY 2020-2029 TIP.

### **Transit Safety Planning and Target Setting**

Public transit projects included in the STIP align with the transit safety planning and target setting process undertaken by the transit agencies and MPOs. While the North Carolina DOT aided with the development of a template for the initial Public Transportation Agency Safety Plans (PTASPs), each large urban transit provider is responsible for implementing its Public Transportation Agency Safety Plans (PTASP), which includes transit safety targets. Investments are made in alignment with PTASPs with the intent of keeping the state's public transit operations, vehicles, and facilities safe and meeting transit safety targets. State and federal funding sources that can be used by transit agencies for operations, vehicles, and facility improvements are outlined in the Public Transportation Project Funding section of the NCDOT 2020-2029 Current STIP. Individual transit agencies determine the use of these sources for capital and operating expenses based on their local needs.

Amendment 9 8 of 27



Amendment 9 9 of 27

### **Financial Plan**

The Financial Plan includes projects in the first six years of the committed State Transportation Improvement Program (2020-2025) portion of the document as shown in Table 1. Information concerning the other years (2026-2029), including the Developmental Program projects, is included for illustrative purposes in Table 2.

Project prioritization is accomplished through the STI. The process for this TIP is known as P5.0 and was developed cooperatively by a workgroup designated in state law made up of NCDOT staff and representatives of MPOs, RPOs, and urban and rural coalitions. Criteria was established, defined, and weighted for all modes to be used to calculate quantitative scores. These scores account for 100% of the score at the Statewide Mobility tier, 70% at the Regional Impact tier, and 50% at the Division Needs tier. Local input points, in accordance with established local methodology, account for the remaining percentages at the Regional Impact and Division Needs tiers. The local input is divided equally between the NCDOT Division 3 Engineer and the MPO.

All expenditures are expressed in current year dollars as is listed in the document tables. However, it is anticipated that costs will rise over the life of the document by approximately 2% per year. Revenue is anticipated to be stable through the life of the document, ensuring funding availability for all projects within the first four years. Adjustments are made by NCDOT on an annual basis to ensure anticipated costs are reflective of the most current assessments.

Funding from the following federal programs is included:

- HSIP Highway Safety Improvement Program
- NHP National Highway Performance Program
- T State Highway Trust Funds
- FBUS Bus and Bus Facilities (5339)
- FMPL Metropolitan Planning (Transit)
- FUZ Urbanized Area Formula Grant (Transit)

### **Highway**

Highway projects fall within many categories, including roadway widening, new roadway, roadway modernization, access management, intersection improvements, interchange upgrade, and bridge replacement. All highway projects, except bridge and safety, compete for funding through STI. Project selection ensures fiscal constraint at all levels. It is anticipated that revenue from all sources, both federal and state, will be available at the necessary levels for completion of programmed projects.

Highway Expenditures FY 2020-2027 (\$thousands)							
Funding Source	Total Amount						
Surface Transportation Block Grant (Any Area)	\$9,900						
Highway Safety Improvement Program	\$1,097						
National Highway Performance Program	\$9,320						
State Highway Trust Funds	\$156,643						
Total	\$176,960						

Table 1

Amendment 9 10 of 27

Highway Expenditures* FY 2028	3-2032 (\$thousands)
Funding Source	Total Amount
National Highway Performance Program	\$35,316
Highway Safety Improvement	\$403
State Highway Trust Funds	\$408,016
Total	\$443,735

Table 2 \*Anticipated funding

### **Public Transportation**

The primary funding source for public transportation is through the Urbanized Area Formula Grant (Section 5307) fund. This requires a local match for operating expenses of 50% (Table 3). The local match for capital projects is 20% (Table 4). While the state can provide matching funds for capital projects, these are awarded on a competitive basis through STI and are therefore not assumed to be available. All revenue/expenditures for public transportation are based on year of expenditure, computed at 2% annually.

Transit Operating Expenditures FY 2020-2025 (\$thousands)									
FUZ	Local	Match	Total						
FUZ	SMAP	Local	iotai						
\$2,937	\$668	\$2,268	\$5,874						

Table 3

Transit Capital/Construction Expenditures FY 2020-2025 (\$thousands)										
FUZ	т	FBUS	Local	Match	Total					
FUZ	•	гвоз	State	Local	iotai					
\$12,569	\$295	\$4,500	\$153	\$2,567	\$20,084					

Table 4

The state provides assistance with planning and operating expenses.

-	Transit Planning Expenditures FY 2020-2025 (\$thousands)												
		Local	Local Match										
		State	Local	Total									
FUZ	\$437	\$55	\$55	\$547									
FMPL	\$183	\$32	\$32	\$247									

Table 5

Anticipated public transportation revenue includes

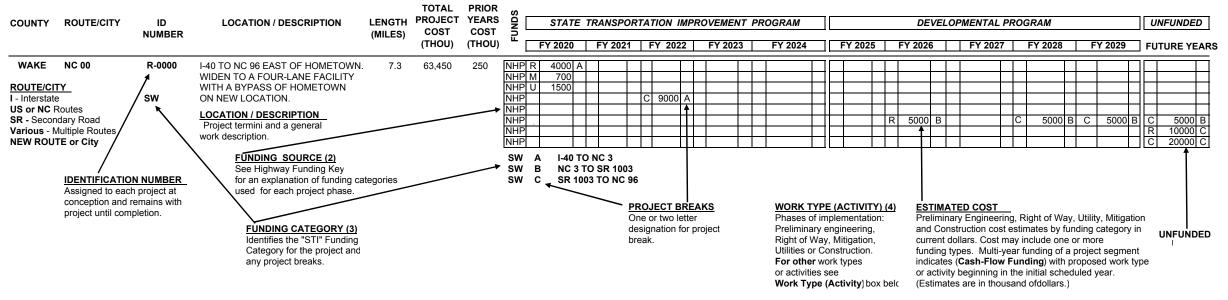
	Anticipated Revenue FY 2020-2025 (\$thousands)												
FUZ	FMPL	Т	FBUS	State	SMAP	Local Total							
\$15,943	\$183	\$295	\$4,500	\$240	\$240	\$4,923	\$26,752						

Table 6

Amendment 9 11 of 27

### **HIGHWAY PROGRAM**

### TYPE OF WORK / ESTIMATED COST IN THOUSANDS / PROJECT BREAKS



(1) IDENT	TIFICATION NUMBER
ı	- Interstate
R, A	- Rural
M, X	Special
U	- Urban
В	- Bridge Replacement
AV	- Aviation
E	- Enhancements, Call,
EB	Bicycle & Pedestrian
EL	Local
ER	Roadside
S	
EE	- Mitigation
K	- Rest Area
L	- Landscape
P, SB	- Passenger Rail
SR	- Safe Routes to School
W, SI, SF	
Y, Z F	- Railroad-Highway Crossings
F FS	<ul><li>Ferry</li><li>Feasibility Study</li></ul>
T	<ul> <li>Public Transportation</li> </ul>

APD - Appalachian Development	HRRR - High Risk Rural Roads	] [
BA - Bonus Allocation	HSIP - Highway Safety Improvement Program	E
BG - Surface Transportation Block Grant Program (Uncategorized)	L - Local	⊦
BG5200 - Surface Transportation Block Grant Program (5K - 200K)	NHP - National Highway Performance Program	F
BGANY - Surface Transportation Block Grant Program (Any Area)	NHPB - National Highway Performance Program (Bridge)	S
BGBA - Surface Transportation Block Grant Program (Bonus Allocation)	NHPBA - National Highway Performance Program (Bonus Allocation)	т
BGDA - Surface Transportation Block Grant Program (Direct Attributable)	NHPIM - National Highway Performance Program (Interstate Maintenance)	-
BGIM - Surface Transportation Block Grant Program (Interstate Maintenance)	O - Other	
BGLT5 - Surface Transportation Block Grant Program (Less than 5K)	S - State	
<b>BGOFF</b> -Surface Transportation Block Grant Program (Off System Bridge)	S (M) - State Match	
BOND (R) - Revenue Bond	T - State Highway Trust Funds	
CMAQ - Congestion Mitigation	TA - Transportation Alternatives Program (Uncategorized)	
DP - Discretionary or Demonstration	TA5200 - Transportation Alternatives Program (5K - 200K)	
ER - Emergency Relief Funds	TAANY - Transportation Alternatives Program (Any Area)	
FLAP - Federal Lands Access Program	TADA - Transportation Alternatives Program (Direct Attributable)	
HP - Federal-Aid High Priority	TALT5 - Transportation Alternatives Program (Less than 5K)	
		1

(2) FUNDING KEY FOR HIGHWAY FUNDING SOURCES

### (4) WORK TYPE (ACTIVITY) (3) FUNDING CATEGORY

DIV - Division	A - Acquisition
EX - Exempt	C - Construction

C - Construction

HF - State Dollars (Non-STI) CB - Construction (BUILD NC) REG - Regional CG - Construction (GARVEE)

SW - Statewide F - Feasibility Study TRN -Transition Project

**G** - Grading and Structures

I - Implementation L - Landscaping

M - Mitigation

O - Operations

P - Paving PE - Preliminary Engineering

R - Right of Way

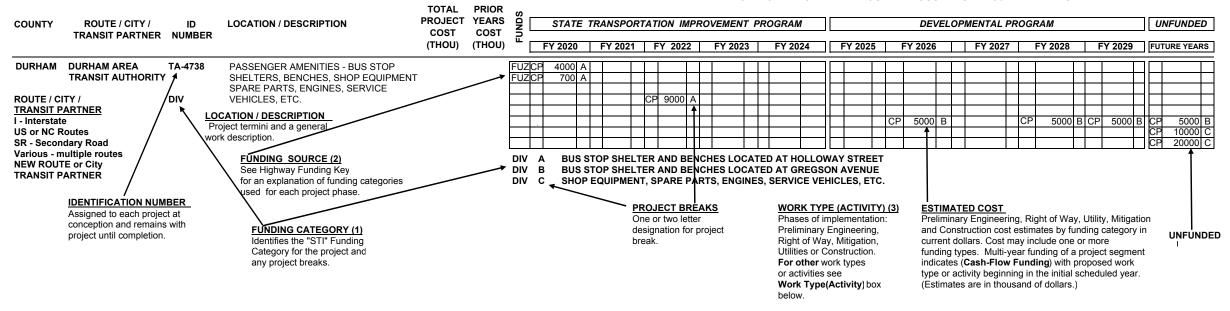
RB - Right of Way (BUILD NC)

RG - Right of Way (GARVEE) S - Structure

U - Utilities

### **NON HIGHWAY PROGRAM**

### TYPE OF WORK / ESTIMATED COST IN THOUSANDS / PROJECT BREAKS



### (1) FUNDING CATEGORY

DIV - Division

REG - Regional SW - Statewide

**HF** - State Dollars (Non-STI)

CMAQ - Congestion Mitigation **DP** - Discretionary or Demonstration

FBBF - Bus and Bus Facilities Formula (5339)

BGDA - STBG Program - Direct Attributable

FBUS - Bus and Bus Facilities (5339)

FED - Federal Rail Funds

FEDT - Undesignated Federal Transit Funds

FEPD - Enhanced Mobility Adults and People with Disabilities (5310)

FF - Federal Ferry

FLAP - Federal Lands Access Program

FMOD - Fixed Guideway Modifications

FMPL - Metropolitan and Statewide Planning (5303/5304)

FNF - New Freedom Program (5317)

FNS - New Starts - Fixed Guideway CIG - Capital (5309)

FNU - Non Urbanized Area Formula Program (5311)

FSGR - State of Good Repair Formula (Rail) (5337)

### (2) FUNDING SOURCES KEY

ADTAP - Applalachian Development Transportation Assistance Pgm. FSPR - State Planning and Research

FSSO - Federal State Safety Oversight (Rail) (5329)

FUZ - Urbanized Area Formula Program (5307)

HP - Federal-Aid High Priority

JARC - Job Assistance and Reverse Commute (5316)

L - Local

O - Other

RR - Rail-Highway Safety

RTAP - Rural Transit Assistance Program

S - State

S (M) - State Match

SMAP - Operating Assistance and State Maintenance

SRTS - Safe Routes to School

STHSR - Stimulus High Speed Rail T - State Highway Trust Funds

TADA - Transportation Alternatives Program - (Direct Attributable)

TIGER DISC - TIGER Discretionary Grants

### (3) WORK TYPE (ACTIVITY)

A - Acquisition

AD - Administrative C - Construction

CP - Capital

I - Impementation

O - Operations

Oc - OPS Funded Capital

PE - Preliminary Engineering

PL - Planning / Design

R - Right-of-Way

TYPE OF WORK / ESTIMATED COST IN THOUSANDS / PROJECT BREAKS TOTAL PRIOR YEARS PROJ STATE TRANSPORTATION IMPROVEMENT PROGRAM DEVELOPMENTAL PROGRAM UNFUNDED ROUTE/CITY ID LENGTH COST COST (THOU) (THOU) FUNDS COUNTY NUMBER LOCATION / DESCRIPTION (Miles) FY 2020 FY 2021 FY 2022 FY 2023 FY 2024 FY 2025 FY 2026 FY 2027 FY 2028 FY 2029 **FUTURE YEARS RURAL PROJECTS** 1110 NHP 500 A NC 24 R-5885 BELGRADE-SWANSBORO ROAD TO 3.0 49610 FRONT STREET. CONSTRUCT REDUCED NHP 500 A (WEST CORBETT CONFLICT INTERSECTIONS. NHP 2500 AVENUE) NHP 7700 R 7700 ONSLOW H171581 NHP 900 NHP 28700 REG A REPLACE CULVERT EAST OF WEST SHORE DRIVE. REG VARIOUS R-5783 DIVISION 3 PROGRAM TO UPGRADE 6280 3780 TA cl 400 INTERSECTIONS TO COMPLY WITH THE С 100 BRUNSWICK AMERICANS WITH DISABILITIES ACT TA С 800 DUPLIN (ADA) USING TRANSPORTATION С 200 **NEW HANOVER ALTERNATIVES (TA) FUNDS.** 800 ONSLOW С 200 PENDER SAMPSON DIV IN PROGRESS; "S" FUNDS REFLECT STATE HIGHWAY FUNDS SR 1509 R-5948 JONES ROAD TO SR 1565 (SMALLWOOD 2.2 3500 25600 500 ROAD). WIDEN ROADWAY. 500 (QUEENS CREEK ROAD) ONSLOW H171545 DIV **URBAN PROJECTS** 1.4 210529 93309 NHP 34775 C US 17 U-4007 US 17 BUSINESS TO SR 1326 (DRUMMER NHP KELLUM ROAD) IN JACKSONVILLE. ADD 26300 C ONSLOW ADDITIONAL LÂNES AND CONSTRUCT NHP R 32345 D ROUTES ON NEW LOCATION. NHP С 16600 D 3600 E SR 1308 (BELL FORK ROAD) TO EAST OF SR 1470 (WESTERN BOULEVARD), - COMPLETE Α COUNTRY CLUB ROAD TO SR 1470 (WESTERN BOULEVARD). - COMPLETE WESTERN BOULEVARD TO FAIRWAY DRIVE. FAIRWAY DRIVE TO DRUMMER KELLUM ROAD. NC 53: FROM US 17 (MARINE BOULEVARD) TO SR 2716 (EXCHANGE DRIVE). - COMBINED WITH U-5736 AND U-5508. RIGHT-OF-WAY IN PROGRESS. SW H142236 US 17 10 NHP 300 MCDANIEL DRIVE /WORKSHOP LANE. 0.5 U-6107 1410 UPGRADE INTERSECTION. NHP 100 ONSLOW H170604 NHP

DIV - Division Category	EX - Exempt Category	SD - State Dollars (Non STI)
HF - State Dollars (Non STI)	REG - Regional Category	
SW - Statewide Category	TRN - Transition Project	

TOTAL PRIOR
PROJ YEARS
UMBER LOCATION / DESCRIPTION (Miles) (THOU) FUNDS FY 2020 FY 2021 FY 2022 FY 2023 FY 2024 FY 2025 FY 2026 FY 2027 FY 2028 FY 2029 FUTURE YEAR

KOOTE/CITT	ID		LENGTH	COST	COS1 L											
COUNTY	NUMBER	LOCATION / DESCRIPTION	(Miles)	(THOU)	(THOU) FUNDS	FY 2020	FY 2021	FY 2022	FY 2023	FY 2024	FY 2025	FY 2	026 FY 202	27 FY 2028	FY 2029	FUTURE YEARS
<b>URBAN PROJEC</b>	<u>TS</u>															
US 17	U-6065	NC 172 (SNEADS FERRY ROAD/SR 1518	1.0	4750	750 T		$\bot\bot\bot$			R 500						
ONSLOW	H150966	(OLD FOLKSTONE ROAD). INSTALL			T	+	+	+	$\bot$	U 100	$\bot$		$\Box$	$\bot$	$\bot$	
		SUPER-STREET WITH INTERSECTION IMPROVEMENTS.			T	++	+	++-+			$\perp$	C 1900		$\bot$	$\bot$	
		IMPROVEMENTS.			HSIP		$\bot\bot\bot$					C 1500				
SW																
US 17	U-5951	US 17 BUSINESS (MARINE	3.0	18750	1350 T	$\overline{}$			1 1		T 1		R 500	R 500	1 1 1	<del>1 1 1 1 1 1 1 1 1 1 1 1 1 1 1 1 1 1 1 </del>
ONSLOW	H150368	BOULEVARD). UPGRADE AT-GRADE	3.0	10730	T T	+	<del>                                     </del>	<del>                                     </del>	+ +	<del>                                     </del>	1 1		U 2500	U 2500	+ + +	
ONOLOW	11130300	INTERSECTION TO PARTIAL			T								1 1			C 11400
REG																_
US 258/NC 24	U-6148	SR 1329 (RHODESTOWN FIRE	0.5	1650	260 NHP	$\bot$	$\Box$	$\Box$						R 500		
(RICHLANDS		DEPARTMENT ROAD). IMPROVE INTERSECTION.			NHP	++	+	+++		$\Box$				U 140		
HIGHWAY)		INTERSECTION.			NHP											C 750
ONSLOW	H171392															
REG																_
NC 24	U-5716	US 258 (RICHLANDS HIGHWAY)	1.0	76193	2150 T	$\bot$							R 15014		R 15015	
ONSLOW	H111198	INTERSECTION. CONVERT AT-GRADE INTERSECTION TO INTERCHANGE.			T										C 7250	C 21750
sw																
					PROJECT B	EING LET WITH	U-5739									
NC 53	U-5736	US 17 (MARINE BOULEVARD) TO NC 24	2.6	34980	7790 T	R 5290					1					
(WESTERN		(LEJEÙNE BOULEVARD) IN			T										C 7300	C 14600
BOULEVARD)		JACKSONVILLE. CONSTRUCT ACCESS														
ONSLOW	H090798	MANAGEMENT IMPROVEMENTS.														
REG																
					COMBINED	NITH U-4007E A	ND U-5508 - RIGH	T-OF-WAY IN PROGRE	SS.							
NC 53	U-6081	SR 1308 (GUM BRANCH ROAD) TO US 17	7 3.4	32400	1000 T	$\top$					1 1	R 2400				
(WESTERN		(MARINE BOULEVARD). UPGRADE TO			T							U 1000				
BOULEVARD)		REDUCED CONFLICT INTERSECTIONS.			T											C 28000
ONSLOW	H150380															
REG																
	U-5949	US 17 TO SOUTH OF SR 1518 (OLD	5.8	47948	1150 T	T					R 2156	R 2156				
NC 210																
NC 210 ONSLOW	H111205-A	FOLKSTONE ROAD). WIDEN TO MULTI- LANES.			T		$\Box$				U 1000					

DIV - Division Category EX - Exempt Category SD - State Dollars (Non STI)
HF - State Dollars (Non STI) REG - Regional Category
SW - Statewide Category TRN - Transition Project

Page 2 of 13

COST AND SCHEDULES ARE PRELIMINARY AND SUBJECT TO SIGNIFICANT CHANGE AS MORE INFORMATION BECOMES AVAILABLE

REG

ROUTE/CITY

TYPE OF WORK / ESTIMATED COST IN THOUSANDS / PROJECT BREAKS TOTAL PRIOR YEARS PROJ STATE TRANSPORTATION IMPROVEMENT PROGRAM DEVELOPMENTAL PROGRAM UNFUNDED ROUTE/CITY ID LENGTH COST COST (THOU) (THOU) FUNDS COUNTY NUMBER LOCATION / DESCRIPTION (Miles) FY 2020 FY 2021 FY 2022 FY 2023 FY 2024 FY 2025 FY 2026 FY 2027 FY 2028 FY 2029 **FUTURE YEARS URBAN PROJECTS** 6250 A 6250 A SR 1308 SR 1322 (SUMMERSILL SCHOOL ROAD) 3.8 66510 U-5793 TO SR 1390 (COUNTRY CLUB 500 A (GUM BRANCH ROAD) **BOULEVARD). UPGRADE TO REDUCED** 9000 A ONSLOW H090911 CONFLICT INTERSECTIONS. R 6300 B R 6300 U 4000 B 27900 B DIV A H090911 SR 1322 (SUMMERSILL SCHOOL ROAD) TO SR 1324 (RAMSEY ROAD). DIV B SR 1324 (RAMSEY ROAD) TO SR 1390 (COUNTRY CLUB BOULEVARD). H170491 SR 2714 NC 53 (WESTERN BOULEVARD) TO US 17 3.8 1750 T 6707 A U-5791 73089 (NEW BERN HIGHWAY). WIDEN TO (JACKSONVILLE 1963 MULTI-LANES, PART ON NEW LOCATION 12774 9163 PARKWAY 387 A 13006 3371 A 9888 B EXTENSION) 445 B ONSLOW H111194 NC 53 (WESTERN BOULEVARD) TO SR 1324 (RAMSEY ROAD). - PLANNING/DESIGN IN PROGRESS DIV A SR 1324 (RAMSEY ROAD) TO US 17 (NEW BERN HIGHWAY). DIV SR 2715 U-5787 NC 53 (WESTERN BOULEVARD) TO 0.3 21809 800 3400 6800 3400 MCDANIEL DRIVE IN JACKSONVILLE. 2209 (TRADE STREET) **CONSTRUCT ROADWAY ON NEW** 3328 ONSLOW H140510 LOCATION. SR 1308 U-6082 SR 1403 (COUNTRY CLUB 500 1.0 3900 ROAD/HARGETT STREET). IMPROVE 500 (BELL FORK ROAD) INTERSECTION. ONSLOW H150967 SR 1308 U-4906 WEST OF SR 1313 (MILLS FIELDS ROAD) 5.3 21223 5278 BGANY С 159 C 7973 C 6697 C 1116 TO EAST OF SR 1324 (RAMSEY ROAD) IN (GUM BRANCH ROAD) JACKSONVILLE. WIDENING. ONSLOW TRN RIGHT-OF-WAY IN PROGRESS SR 1308 U-5319 SR 1470 (WESTERN BOULEVARD) IN 6403 6403 JACKSONVILLE. IMPROVE (GUM BRANCH ROAD) INTERSECTION. ONSLOW H140362 UNDER CONSTRUCTION

DIV - Division Category	EX - Exempt Category	SD - State Dollars (Non STI)	
HF - State Dollars (Non STI)	<b>REG - Regional Category</b>		
SW - Statewide Category	TRN - Transition Project		
SW - Statewide Category	TRN - Transition Project		

TOTAL PRIOR TYPE OF WORK / ESTIMATED COST IN THOUSANDS / PROJECT BREAKS

					PRIOR								LOI	WORK /	LOTIMA	(ILD C	001 114	111000	סטוואכ	/ FROS	LOID	INLANG							
ROUTE/CITY	ID		LENGTH		YEARS COST			STATE	TRANSF	PORTATIO	ON IMP	ROVEN	IENT P	ROGRAI	М			1 🗆			DEVE	LOPME	NTAL	. PROGRA	AM			UNFUNI	ED
COUNTY	NUMBER		(Miles)		(THOU) FUNDS	FY 2020	)	FY 2021	1	FY 2022		FY 202	23	FY 20	024	FY 2	2025		FY 20	26	FY	2027		FY 2028		FY 2029		FUTURE Y	EAF
URBAN PROJECT		CD 4200 (OUM DDANOU DOAD) TO NO 52	1.1	20200	4000 T														-			1 1			Ты	2300	— 1 [6	R 2300	$\overline{}$
SR 1336 (HENDERSON	U-5903	SR 1308 (GUM BRANCH ROAD) TO NC 53 (WESTERN BOULEVARD). UPGRADE TO REDUCED CONFLICT INTERSECTIONS.		39300	1000 T T	$\pm$			$\Box$		$\pm$							$\Box$		$\pm$			1		Ü	600	╛╘		コ
ROAD) ONSLOW	H111197	REDUCED CONFLICT INTERSECTIONS.			[1 ]									1														33100	_
ONSLOW	11111137																												
DIV																													
NC 24 (LEJEUNE	U-5741	NC 24 BUSINESS (JOHNSON BOULEVARD) TO NC 172. CONSTRUCT	5.2	63253	2500 T	+-+	+	$\vdash$	+	-+	+		$\vdash$	+	+	+	+	++	$\dashv$	+	<del> </del>	+	+	_	R	7180 1685	┥┝	R 7180	-
BOULEVARD)		ACCESS MANAGEMENT IMPROVEMENTS	<b>S</b> .		T																						] [	44708	
ONSLOW	H090909																												
REG																													
					PROJECT IN	CLUDES B-5	650																						
NC 24 Lejeune	U-5508	NC 53 (WESTERN BOULEVARD) IN JACKSONVILLE. UPGRADE	0.5	3012	1262 T																				C	1750	╛┖		_
BOULEVARD)		INTERSECTION AND DRAINAGE.																											
ONSLOW	H140840																												
sw																													
					RIGHT-OF-W	AY IN PROG	RESS -	COMBINE	WITH U-5	736 AND U	J-4007E.			_															
US 17 BUSINESS	U-5950	SR 1336 (HENDERSON DRIVE). IMPROVE INTERSECTION.	1.0	1007	500 T	+	+	-	+		+		$\vdash$	+	+	_	107 100	₩	-	+	-	+	+		$+\!+$		┨┝	+ +	$\dashv$
(MARINE BOULEVARD)		INTEROEUTION.			<del>i</del>	+	$\dashv$				$\dashv$		$\vdash$	+	+	┪	100	+			3(	00	$\top$		++		1  -		一
ONSLOW	H150377									-				-					-	-				-		-			
REG																													
NC 53	U-5789	SR 2714 (JACKSONVILLE PARKWAY).		6083	1983 T	$\top$	П						П	1	Т	C 2	050	С	2050			П	Т		TT		$\top$	1	$\neg$
(WESTERN		IMPROVE INTERSECTION.																						-		-		-	
BOULEVARD)																													
ONSLOW	H140364																												
REG					DIQUE OF 1	/AV IN DDGG	DECC																						
US 17	U-5735	SR 1130 (OLD MAPLEHURST ROAD) IN		55495	RIGHT-OF-W	AY IN PROG	RESS						П	1	$\overline{}$	т		Т		I R	23	10	R	2310	$\top$		$\top$	Т	$\overline{}$
(WILMINGTON		JACKSONVILLE. CONSTRUCT			T		士				丗		口			工	土	世		I			Ī		С	2500		C 45400	
HIGHWAY)		INTERCHANGE AND ASSOCIATED IMPROVEMENTS TO MCAS NEW RIVER			0		С	1075	Α																		J		$\Box$
ONSLOW	H090800	MAIN GATE.			EX A		ROAD	WAY IMP	ROVEMEN	ITS TO DO	UGLAS	GATE E	NTRANG	CE OTH	IER FUN	DS REP	RESENT	DEPAR	RTMENT	OF DEF	ENSE F	FUNDS.							
REG																													
																													_

DIV - Division Category EX - Exempt Category SD - State Dollars (Non STI)
HF - State Dollars (Non STI) REG - Regional Category
SW - Statewide Category TRN - Transition Project

Page 4 of 13

TYPE OF WORK / ESTIMATED COST IN THOUSANDS / PROJECT BREAKS

				TOTAL	PRIOR							11	TPE OF	WUKK	/ ESTIN	IAIEL	COST	IN THO	USAN	ו פעו	KOJE	, I DRE	ANO						
ROUTE/CITY	ID		LENGTH		YEARS			STATE	TRANS	PORTA1	TION IM	PROVE	MENT P	ROGRA	AM			$\neg$			D	EVELOF	MENT	AL PRO	OGRAM		UNFUI	NDED	
COUNTY	ID Number	LOCATION / DESCRIPTION	LENGTH (Miles)		COST L (THOU) FUNDS	FY 202	20	FY 202	1	FY 202	2	FY 20	)23	FY	2024	F	Y 2025		F۱	2026		FY 202	27	FY	2028	F	7 2029	FUTURE	YEARS
URBAN PROJECTS	3		, ,	, ,	, ,																								
US 17 BUSINESS	U-5728	SR 1308 (BELL FORK ROAD) IN		7201	3201 T											С	2000	С	20	00									
(MARINE		JACKSONVILLE. IMPROVE INTERSECTION.																											
BOULEVARD)		INTEROLOTION.																											
ONSLOW	H140361																												
REG					2007.05			_																					
COMMERCE DRIVE	U-5878	COMMERCE DRIVE TO SR 1406 (PINEY	0.2	6025	RIGHT-OF-\	AY IN PRO	JGRES	S 	С	788	10	290	ol I	cl ·	110	т т			1	-	т т		$\overline{}$	1	т т	1		<del> </del>	
EXTENSION	U-3070	GREEN ROAD). CONSTRUCT ROADWA		6023	2223 1	-				700		J 230	<u> </u>	VI.	110														
ONSLOW	H140368	ON NEW LOCATION.																											
DIV																													
510					RIGHT-OF-V	AY IN PRO	OGRES	S																					
US 258/NC 24	U-5739	SR 1212 (PONY FARM ROAD) TO SR 12	13 1.9	18100	5200 T																					C :	000	C 12400	
(RICHLANDS		(BLUE CREEK ROAD). CONSTRUCT			·																								
HIGHWAY)		REDUCED CONFLICT INTERSECTIONS.																											
ONSLOW	H141536																												
REG					DIQUIT OF 1	/AV IN DD	20050	DDO IFOT	DEINO L	-T \A/ITII \	A/ITIL I I 5	740																	
US 258/NC 24	U-5719	SR 1219 (BLUE CREEK ROAD)/SR 1396	0.5	3635		AT IN PRO	JGKES	S -PROJECT	BEING LE	EI WIIH V	WIIH U-3	0/16.				_													
(RICHLANDS	0-37 13	(RIDGE ROAD). REALIGN	0.5	3033	3033																								
HIGHWAY)		INTERSECTIONS TO FORM ONE AT-																											
ONSLOW	H142183	GRADE INTERSECTION.																											
sw																													
OW					UNDER CO	ISTRUCTIO	ON																						
SR 1308	U-6200	WILLIAMSBURG PARKWAY TO INDIAN	0.9	7746	10 T																		R						
(GUM BRANCH		DRIVE. UPGRADE TO REDUCED			T											ш					$\perp$		U	113	6				
ROAD)		CONFLICT INTERSECTIONS.			T								$\perp$															C 4900	
ONSLOW	H170571																												
DIV																													
BRIDGE PROJECTS												_		-I .	1											_			
SR 1509	B-5944	REPLACE BRIDGE 660077 OVER QUEEN'S CREEK.		11100	500 T	+	$\vdash$		$\vdash$	$\vdash$	$\vdash$	+	++	к :	500	l cl	5050	- c	50	150	++	-+	+	1	++	+	+	$\vdash$	$\vdash$
(QUEENS CREEK ROAD)		QUELITO UNLEN.			<u> </u>			- 1							!	1 4	3030	1 0	, 30	50				1					
ONSLOW																													
DIV																													
עוע																_													

DIV - Division Category EX - Exempt Category SD - State Dollars (Non STI)
HF - State Dollars (Non STI) REG - Regional Category
SW - Statewide Category TRN - Transition Project

Page 5 of 13

TYPE OF WORK / ESTIMATED COST IN THOUSANDS / PROJECT BREAKS TOTAL PRIOR PROJ YEARS STATE TRANSPORTATION IMPROVEMENT PROGRAM DEVELOPMENTAL PROGRAM UNFUNDED ROUTE/CITY ID LENGTH COST COST COUNTY NUMBER LOCATION / DESCRIPTION (Miles) (THOU) (THOU) FUNDS FY 2020 FY 2021 FY 2022 FY 2023 FY 2024 FY 2025 FY 2026 FY 2027 FY 2028 FY 2029 **FUTURE YEARS** MITIGATION PROJECTS VARIOUS EE-4903 **ECOSYSTEMS ENHANCEMENT** 5505 5505 PROGRAM FOR DIVISION 3 PROJECT BRUNSWICK MITIGATION. DUPLIN **NEW HANOVER** ONSLOW PENDER SAMPSON IN PROGRESS **HIGHWAY SAFETY PROJECTS** NC 53 SF-4903F SR 1109 (HOLLY SHELTER ROAD). 49 49 REALIGNMENT AND LANE ONSLOW CONSTRUCTION. TRN UNDER CONSTRUCTION - COMBINED FOR LETTING WITH R-5023B AND C. NC 172 W-5602 CAMP LEJEUNE GATE TO NC 210. 25840 13657 472 472 472 472 472 CONVERT TWO LANE ROADWAY TO C 5103 ONSLOW THREE LANE ROADWAY WITH A TWO WAY LEFT TURN LANE. REG

UNDER CONSTRUCTION. BUILD NC BOND FUNDING: \$5,500,000 FOR CON PAYBACK 2021 - 2035 (FY 2021 / YRS 2&3 SALE).

DIV - Division Category EX - Exempt Category SD - State Dollars (Non STI)
HF - State Dollars (Non STI) REG - Regional Category
SW - Statewide Category TRN - Transition Project

TYPE OF WORK / ESTIMATED COST IN THOUSANDS / PROJECT BREAKS TOTAL PRIOR YEARS PROJ STATE TRANSPORTATION IMPROVEMENT PROGRAM DEVELOPMENTAL PROGRAM UNFUNDED ROUTE/CITY ID LENGTH COST COST NUMBER COUNTY LOCATION / DESCRIPTION (Miles) (THOU) (THOU) FUNDS FY 2020 FY 2021 FY 2022 FY 2023 FY 2024 FY 2025 FY 2026 FY 2027 FY 2028 FY 2029 **FUTURE YEARS HIGHWAY SAFETY PROJECTS** HSIP 34 A **VARIOUS** SAFETY IMPROVEMENTS AT VARIOUS 4868 HS-2003 LOCATIONS IN DIVISION 3. HSIP C 3432 B BRUNSWICK HSIP 31 C DUPLIN HSIP 154 NEW HANOVER HSIP 533 O ONSLOW HSIP 271 P PENDER HSIP 184 Q SAMPSON HSIP 23 R HSIP 114 S HSIP 32 T HSIP 37 U HSIP 23 V DIV A INSTALL NEAR SIDE SIGNAL HEADS ON A PEDESTAL ON BOTH OF SR 1217 (17TH STREET) AT DOCK STREET IN WILMINGTON. DIV B INSTALL PAVEMENT MARKINGS ALONG VARIOUS ROUTES DIV C SR 1535 (LIDDELL ROAD) AND SR 1534 (DRUMMERSVILLE ROAD), INSTALL ALL WAY STOP. REG NC 403 AT SR 1306 (BEAUTANCUS ROAD), INSTALL ALL WAY STOP, STOP AHEAD WARNING SIGNS, BRIGHTSIDES, STOP BARS, CONCRETE ISLAND, AND REFRESH PAVEMENT MARKINGS. REMOVE ACTUATED CURVE WARNING FLASHER. SW O US 74/76 AT SR 1714 (ENTERPRISE DRIVE) AND US 74/76 AT SR 1494 (WOOD TREATMENT ROAD). INSTALL TRAFFIC SIGNALS. SW US 117 (SHIPYARD BOULEVARD) AT CONVERSE ROAD / LONGSTREET DRIVE IN WILMINGTON, UPGRADE TRAFFIC SIGNAL AND ADD PEDESTRIAN ACCOMMODATIONS. US 17 (DAWSON STREET) AT US 421 (3RD STREET) IN WILMINGTON, UPGRADE TRAFFIC SIGNAL, UPGRADE PAVEMENT MARKINGS, AND ADD PEDESTRIAN ACCOMMODATIONS. REG Q REG R US 421 AT SR 1573 (DOW ROAD) IN CAROLINA BEACH. UPGRADE TRAFFIC SIGNAL REG S US 17 BUSINESS (MARKET STREET) AND SR 1272 (NEW CENTRE DRIVE), INSTALL CROSSWALKS. SW T US 17 BUSINESS (MARKET STREET) AT SR 2219 (GREEN MEADOWS DRIVE) IN WILMINGTON. UPGRADE TRAFFIC SIGNAL. DIV U SR 2048 (GORDON ROAD) JUST WEST OF I-40. INSTALL SIX INCH PAVEMENT MARKINGS. SW V US 17/76 (OLEANDER DRIVE) AT SR 1209 (INDEPENDENCE BOULEVARD) IN WILMINGTON. UPGRADE TRAFFIC SIGNAL WITH PEDESTRIAN ACCOMMODATIONS. VARIOUS W-5803 SAFETY IMPROVEMENTS AT VARIOUS 636 HSIP 42 A LOCATIONS IN DIVISION 3. HSIP C 438 B BRUNSWICK HSIP 82 C DUPLIN HSIP С 17 D NEW HANOVER HSIP 57 E ONSLOW REG A US 74 (EASTWOOD ROAD) AT US 17 (MILITARY CUTOFF ROAD), AND US 74 (EASTWOOD ROAD) AT CAVALIER DRIVE IN WILMINGTON. UPGRADE PEDESTRIAN SIGNALS. PENDER SW B US 17 BETWEEN NEW HANOVER / PENDER COUNTY LINE AND MILE POST 19.3 IN ONSLOW COUNTY. INSTALL SHOULDER RUMBLE STRIPS. SAMPSON REG C US 17 BUSINESS (MARINE BOULEVARD) AND SR 1402 (OLD BRIDGE STREET). UPGRADE TRAFFIC SIGNAL, PAVEMENT MARKINGS, AND IMPROVE SIGHT DISTANCE. NC 24 (WEST CORBETT AVENUE) AND SR 1512 (OLD HAMMOCKS ROAD), UPGRADE PEDESTRIAN SIGNALS. SW D 株色が同以AL PROJECTS ANDC 53 (WESTERN BOULEVARD) AND CENTER STREET / LIBERTY DRIVE. UPGRADE TRAFFIC SIGNAL AND ADD ADDITIONAL SPEED LIMIT SIGNS. VARIOUS W-5203 23708 21485 HSIP 23 U **DIVISION 3 RUMBLE STRIPS. GUARDRAIL. SAFETY AND LIGHTING** HSIP BRUNSWICK 1550 U IMPROVEMENTS AT SELECTED HSIP С DUPLIN LOCATIONS. **NEW HANOVER** DIV DIV DIVISION 3 RUMBLE STRIPS, GUARDRAIL, SAFETY AND LIGHTING IMPROVEMENTS AT SELECTED LOCATIONS. ONSLOW REG REG DIVISION 3 RUMBLE STRIPS, GUARDRAIL, SAFETY AND LIGHTING IMPROVEMENTS AT SELECTED LOCATIONS. PENDER SW SW DIVISION 3 RUMBLE STRIPS, GUARDRAIL, SAFETY AND LIGHTING IMPROVEMENTS AT SELECTED LOCATIONS. SAMPSON REG U NC 53 (WESTERN BOULEVARD) AT SR 1336 (HENDERSON DRIVE). INTERSECTION IMPROVEMENTS. DIVISION PURCHASE ORDER CONTRACT (DPOC) - IN PROGRESS

DIV - Division Category EX - Exempt Category SD - State Dollars (Non STI)
HF - State Dollars (Non STI) REG - Regional Category
SW - Statewide Category TRN - Transition Project

Page 7 of 13

TYPE OF WORK / ESTIMATED COST IN THOUSANDS / PROJECT BREAKS TOTAL PRIOR YEARS PROJ STATE TRANSPORTATION IMPROVEMENT PROGRAM DEVELOPMENTAL PROGRAM UNFUNDED ROUTE/CITY ID LENGTH COST COST COUNTY NUMBER LOCATION / DESCRIPTION (Miles) (THOU) (THOU) FUNDS FY 2020 FY 2021 FY 2022 FY 2023 FY 2024 FY 2025 FY 2026 FY 2027 FY 2028 FY 2029 **FUTURE YEARS HIGHWAY SAFETY PROJECTS** 2536 HSIP 1375 C **VARIOUS** SAFETY IMPROVEMENTS AT VARIOUS W-5703 **LOCATIONS IN DIVISION 3.** HSIP 127 C BRUNSWICK BGDA 462 C DUPLIN 116 C **NEW HANOVER** HSIP 3700 С ONSLOW HSIP 30 DIV PENDER HSIP 15 DIV 180 DIV SAMPSON HSIP R 30 RE HSIP С 15 RE 180 RE HSIP 40 SW С HSIP С 20 SW 240 SW REG C US 421 (CAROLINA BEACH ROAD) FROM US 117 / NC 132 (COLLEGE ROAD) TO 200 FEET NORTH OF WILDUGHBY PARK, INSTALL CURB AND GUTTER, MULTI-USE PATH, SIDEWALK PEDESTRIAN SIGNALS, HIGH VISIBILITY CROSSWALKS, AND LIGHTING. - BG-DA FUNDS USED FOR CONSTRUCTION OF MULTI-USE PATH EXTENSION FOR MONKEY JUNCTION PEDESTRIAN IMPROVEMENT PROJECT. SAFETY IMPROVEMENTS AT VARIOUS LOCATIONS. DIV DIV REG REG SAFETY IMPROVEMENTS AT VARIOUS LOCATIONS. SW SW SAFETY IMPROVEMENTS AT VARIOUS LOCATIONS. IN PROGRESS **AVIATION PROJECTS** 397 ALBERT J. ELLIS AV-5804 ACQUIRE LAND FOR ROADWAY 697 RELOCATION, RPZ AND RUNWAY AIRPORT (OAJ) 300 EXTENSION. ONSLOW A150605 REG OTHER FUNDS ARE AIRPORT FUNDS ALBERT J. ELLIS AV-5806 **EXTEND RUNWAY 23 AND TAXIWAY A.** 12880 12580 AIRPORT (OAJ) ONSLOW A150610 REG OTHER FUNDS ARE AIRPORT FUNDS AV-5733 **DESIGN AND CONSTRUCT RUNWAY 23** 750 ALBERT J. ELLIS HOLDING APRON. AIRPORT (OAJ) ONSLOW A130292 REG ALBERT J. ELLIS AV-5805 ACQUIRE LAND FOR RUNWAY 361 EXTENSION AND ROADWAY AIRPORT (OAJ) RELOCATION. A150604 ONSLOW OTHER FUNDS ARE AIRPORT FUNDS

DIV - Division Category EX - Exempt Category SD - State Dollars (Non STI)
HF - State Dollars (Non STI) REG - Regional Category
SW - Statewide Category TRN - Transition Project

Page 8 of 13

TYPE OF WORK / ESTIMATED COST IN THOUSANDS / PROJECT BREAKS TOTAL PRIOR YEARS PROJ STATE TRANSPORTATION IMPROVEMENT PROGRAM DEVELOPMENTAL PROGRAM UNFUNDED ROUTE/CITY ID LENGTH COST COST COUNTY NUMBER LOCATION / DESCRIPTION (Miles) (THOU) (THOU) FUNDS FY 2020 FY 2021 FY 2022 FY 2023 FY 2024 FY 2025 FY 2026 FY 2027 FY 2028 FY 2029 **FUTURE YEARS BICYCLE AND PEDESTRIAN PROJECTS** 89 TA5200 1094 DOWNTOWN EB-6012 CHANEY AVENUE TO WARDOLA DRIVE 0.6 1456 IN JACKSONVILLE. CONSTRUCT MULTI-**GREENWAY** С 273 USE PATH. B171216 ONSLOW JACKSONVILLE 1.5 EB-4705 LEJEUNE BOULEVARD GREENWAY. 1956 1956 SOUTH SIDE OF NC 24 (LEJEUNE ONSLOW BOULEVARD), MONTFORD POINT ROAD TO U-5132 GREENWAY TERMINI. TRN UNDER CONSTRUCTION **FERRY PROJECTS** 3250 A REPLACEMENT VESSEL (SUPPORT С **VARIOUS** F-5703 11600 FLEET) FOR TUGS AND BARGES **BEAUFORT** F130001 С 2100 B BERTIE DIV A Z-DRIVE TOWING AND PUSHING TUG - UNDER CONSTRUCTION F130001 BRUNSWICK DIV TWO SUPPORT/ANCHOR TUGS, ONE SUPPORT TUG, THREE BARGES - UNDER CONSTRUCTION CAMDEN CARTERET CHOWAN CRAVEN CURRITUCK DARE DUPLIN GATES GREENE HERTFORD HYDE JONES LENOIR MARTIN **NEW HANOVER** NORTHAMPTON

DIV - Division Category EX - Exempt Category SD - State Dollars (Non STI)
HF - State Dollars (Non STI) REG - Regional Category
SW - Statewide Category TRN - Transition Project

ONSLOW
PAMLICO
PASQUOTANK
PENDER
PERQUIMANS
PITT
SAMPSON
TYRRELL
WASHINGTON

DIV

TOTAL PRIOR

TYPE OF WORK / ESTIMATED COST IN THOUSANDS / PROJECT BREAKS

DOUTE/OITY					YEARS			STATE	TRANSPO	RTATIO	ON IMPR	OVEMEN	T PRO	GRAM			٦г		D	EVELO	PMEN1	AL PR	OGRAM			7 I	UNFUN	IDED
ROUTE/CITY COUNTY	ID Number	LOCATION / DESCRIPTION	LENGTH (Miles)		COST L (THOU) FUNDS	FY 202	0	FY 2021	F\	Y 2022	F	Y 2023		FY 2024	F'	Y 2025		FY 202	FY 2026		2027 FY 2028			FY 2029		1 1	FUTURE	
PUBLIC TRANSPO			(	(	(		-														<u></u>					_ :		
JACKSONVILLE TRANSIT ONSLOW PT	TA-4944	REPLACEMENT BUS - FIXED ROUTE		4450		CP 260 CP 65	CP CP	250 63								$\exists$												
JACKSONVILLE TRANSIT ONSLOW	TA-4943	EXPANSION BUS - FIXED ROUTE		3080	L	CP 390 CP 49 CP 49	CP CP CP	125 16 16	CP CP CP	125 16 16	CP CP CP	125 16 16	CP CP	125 16 16	CP CP	125 16 16	CP CP	125 16 16	CP CP	125 16 16								
PT JACKSONVILLE TRANSIT ONSLOW	TD-4904	FACILITY - TRANSIT CENTER - DOWNTOWN		11810	755 5307 5309 L T	C 4950 C 4500 C 1310 C 295																						
DIV JACKSONVILLE TRANSIT ONSLOW	TG-5220	JACKSONVILLE TRANSIT - MOBILITY MANAGEMENT		478	L	CP 29 CP 4 CP 4	CP CP	30 4 4	CP CP CP	30 4 4	CP CP	31 4 4	CP CP CP	31 4 4	CP CP CP	32 4 4	CP CP CP	32 4 4	CP CP CP	33 4 4								
PT JACKSONVILLE TRANSIT ONSLOW PT	TG-4952	NON-FIXED ROUTE ADA PARATRANSI	Т	927		CP 70 CP 17	CP CP	71 18	CP CP	74 18	CP CP	76 19	CP CP	78 20	CP CP	80 20	CP CP	80 20	CP CP	80 20					$\blacksquare$			$\exists$
JACKSONVILLE TRANSIT ONSLOW	TG-5109	PREVENTIVE MAINTENANCE - FIXED ROUTE		3102		CP 189 CP 47	CP CP	194 49	CP CP	201 50	CP CP	206 52	CP CP	213 53	CP CP	219 55	CP CP	219 55	CP CP	219 55								
PT JACKSONVILLE TRANSIT ONSLOW	TG-5225	ROUTINE CAPITAL-BUS STOP SHELTERS, BENCHES, SHOP EQUIPMENT, SPARE PARTS, ENGINES, SERVICE VEHICLES, ETC.	i,	767		CP 14 CP 3	CP CP	14 3	CP CP	14	CP CP	14	CP CP	15 4	CP CP	16 4	CP CP	16 4	CP CP	16 4			H		H			
PT JACKSONVILLE TRANSIT ONSLOW PT	TG-5225C	MOBILITY MANAGEMENT		890		CP 59 CP 15	CP CP	62 15	CP CP	63 16	CP CP	65 16	CP CP	67 17	CP CP	69 17	CP CP	69 17	CP CP	69 17						Ē		

DIV - Division Category EX - Exempt Category SD - State Dollars (Non STI)
HF - State Dollars (Non STI) REG - Regional Category
SW - Statewide Category TRN - Transition Project

Page 10 of 13

TYPE OF WORK / ESTIMATED COST IN THOUSANDS / PROJECT BREAKS TOTAL PRIOR YEARS PROJ STATE TRANSPORTATION IMPROVEMENT PROGRAM DEVELOPMENTAL PROGRAM UNFUNDED ROUTE/CITY ID LENGTH COST COST (THOU) (THOU) FUNDS COUNTY NUMBER LOCATION / DESCRIPTION (Miles) FY 2020 FY 2021 FY 2022 FY 2023 FY 2024 FY 2025 FY 2026 FY 2027 FY 2028 FY 2029 **FUTURE YEARS PUBLIC TRANSPORTATION PROJECTS** 5307 C 900 **JACKSONVILLE** CONSTRUCT PEDESTRIAN ACCESS AND 900 TL-0002 TRANSIT SAFETY IMPROVEMENTS FOR JACKSONVILLE TRANSIT WITHIN 1/2 ONSLOW MILE OF HIGH VOLUME URBAN FIXED ROUTE BUS STOPS. IMPROVEMENTS WILL INCLUDE NEW SIDE WALK CONNECTIONS. ADA RETROFIT OF EXISTING SIDE WALKS PT NEW PROJECT DEVELOPED FOR FEDERAL FUNDING AWARD. **JACKSONVILLE** TL-0001 CONSTRUCT AN URBAN FIXED-ROUTE 1000 5307 C 1000 TRANSIT SATELLITE TRANSFER FACILITY FOR JACKSONVILLE TRANSIT TO INCLUDE ONSLOW PUBLIC PARKING, SHELTERS. RESTROOMS AND PESSENGER **TERMINAL** PT NEW PROJECT DEVELOPED FOR FEDERAL FUNDING AWARD. **JACKSONVILLE** TO-4923 OPERATING ASSISTANCE 14066 6076 5307 466 0 475 484 0 494 504 514 524 534 385 413 441 TRANSIT 0 344 0 357 0 371 0 0 399 0 0 427 0 0 118 0 113 0 109 0 105 101 97 ONSLOW JACKSONVILLE TP-4908 PLANNING ASSISTANCE - 5307 1093 348 5307 PL TRANSIT PL PL 10 PL PL PL ONSLOW PL **JACKSONVILLE** TP-5102 PLANNING ASSISTANCE - 5303 270 5303 605 TRANSIT PL PL PL PL PL ONSLOW SAFETY & SECURITY - MIN. 1% SET 138 5307 19 20 CP 21 CP 21 **JACKSONVILLE** TS-5114 254 CP CP CP TRANSIT **ASIDE** ONSLOW PT **FUNDS AUTHORIZED IN PROGRESS** TECHNOLOGY - VEHICLE TRACKING. **JACKSONVILLE** TT-4907 2433 1293 5307 216 I CPI 216 TRANSIT FARE COLLECTION, PASSENGER CP INFORMATION, DATA ONSLOW COMMUNICATIONS, TRAFFIC SIGNAL PRIORITY

DIV - Division Category EX - Exempt Category SD - State Dollars (Non STI)
HF - State Dollars (Non STI) REG - Regional Category
SW - Statewide Category TRN - Transition Project

Page 11 of 13

TYPE OF WORK / ESTIMATED COST IN THOUSANDS / PROJECT BREAKS TOTAL PRIOR PROJ YEARS STATE TRANSPORTATION IMPROVEMENT PROGRAM DEVELOPMENTAL PROGRAM UNFUNDED ROUTE/CITY ID LENGTH COST COST COUNTY NUMBER LOCATION / DESCRIPTION (Miles) (THOU) (THOU) FUNDS FY 2020 FY 2021 FY 2022 FY 2023 FY 2024 FY 2025 FY 2026 FY 2027 FY 2028 FY 2029 **FUTURE YEARS PUBLIC TRANSPORTATION PROJECTS** 2150 5311 AD 127 AD 127 127 127 ONSLOW UNITED TK-61450 ADMINISTRATION 3018 TRANSIT AD AD 32 AD 32 32 AD 32 AD 58 AD AD 58 AD JONES ONSLOW PAMLICO PT **FUNDS AUTHORIZED IN PROGRESS** PASSENGER RAIL PROJECTS VARIOUS RC-2003 TRAFFIC SEPARATION STUDY IMPLEMENTATION AND CLOSURES IN BRUNSWICK DIVISION 3. DUPLIN **NEW HANOVER** ONSLOW PENDER SAMPSON DIV PROGRAMMED FOR PRELIMINARY ENGINEERING ONLY. INDIVIDUAL PROJECTS AND FUNDING TO BE REQUESTED IN THE FUTURE AS NEEDED. VARIOUS RX-2003 HIGHWAY-RAIL GRADE CROSSING SAFETY IMPROVEMENTS IN DIVISION 3. BRUNSWICK DUPLIN NEW HANOVER ONSLOW PENDER SAMPSON DIV PROGRAMMED FOR PRELIMINARY ENGINEERING ONLY. INDIVIDUAL PROJECTS AND FUNDING TO BE REQUESTED IN THE FUTURE AS NEEDED. TRAFFIC SEPARATION STUDY VARIOUS Y-5803 IMPLEMENTATION AND CLOSURES IN BRUNSWICK DIVISION 3. DUPLIN NEW HANOVER ONSLOW PENDER SAMPSON

INDIVIDUAL PROJECTS AND FUNDING TO BE REQUESTED IN THE FUTURE AS NEEDED.

DIV - Division Category	EX - Exempt Category	SD - State Dollars (Non STI)
HF - State Dollars (Non STI)	<b>REG - Regional Category</b>	
SW - Statewide Category	TRN - Transition Project	

DIV

TOTAL PRIOR

TYPE OF WORK / ESTIMATED COST IN THOUSANDS / PROJECT BREAKS

PROJ YEARS STATE TRANSPORTATION IMPROVEMENT PROGRAM UNFUNDED DEVELOPMENTAL PROGRAM ROUTE/CITY ID LENGTH COST COST COUNTY NUMBER LOCATION / DESCRIPTION (Miles) (THOU) (THOU) FUNDS FY 2020 FY 2021 FY 2022 FY 2023 FY 2024 FY 2025 FY 2026 FY 2027 FY 2028 FY 2029 **FUTURE YEARS** PASSENGER RAIL PROJECTS

VARIOUS Z-5803 HIGHWAY-RAIL GRADE CROSSING

DUPLIN **NEW HANOVER** ONSLOW PENDER

BRUNSWICK

SAFETY IMPROVEMENTS IN DIVISION 3.

SAMPSON DIV

INDIVIDUAL PROJECTS AND FUNDING TO BE REQUESTED IN THE FUTURE AS NEEDED.

**DIV - Division Category** EX - Exempt Category SD - State Dollars (Non STI) HF - State Dollars (Non STI) REG - Regional Category SW - Statewide Category TRN - Transition Project



# RESOLUTION ADOPTING AMENDMENT 9 RE-PROGRAMMING OF THE JACKSONVILLE URBAN AREA METROPOLITAN PLANNING ORGANIZATION FY 2020-2029 TRANSPORTATION IMPROVEMENT PROGRAM

A motion was made by <u>Royce</u> <u>Bennett</u> and seconded by <u>Cincly</u> <u>Edwards</u> for adoption of the following resolution, and upon being put to a vote, was duly adopted.

**WHEREAS**, the Federal Highway Administration and the Federal Transit Administration require Metropolitan Planning Organization (MPO) to develop a Transportation Improvement Program (TIP) in cooperation with the State and affect public transportation operators within their planning jurisdiction; and

**WHEREAS**, the Jacksonville Urban Area MPO has developed a TIP to include capital and non-capital surface transportation projects within the Jacksonville urban planning area;

**WHEREAS**, the TIP includes a financial plan that demonstrates how it can be implemented within anticipated fiscal constraints; and

**WHEREAS**, the Transportation Advisory Committee reviewed the FY 2020-2029 Metropolitan Transportation Improvement Program (MTIP), originally adopted in December of 2019; and

**WHEREAS**, Amendment 1 through Amendment 8 have been adopted to allow for the reprogramming of projects by adjusting project schedules and/or funding in order to be a fiscally constrained Plan; and

**WHEREAS**, the TIP now requires an adjustment in project schedules and funding in order to be a fiscally constrained Plan, which is hereby presented as Amendment 9; and

**WHEREAS**, a draft of the MTIP has been advertised for public comment in accordance with the Jacksonville Metropolitan Planning Organization Public Participation Plan and no comments were received; and

**NOW, THEREFORE, BE IT RESOLVED**, that the Transportation Advisory Committee hereby adopts Amendment 9 to the FY 2020-2029 Transportation Improvement Program, on this 11<sup>th</sup> day of May, 2023.

Robert Warden, Chairman

Deanna Trebil, TAC Secretary